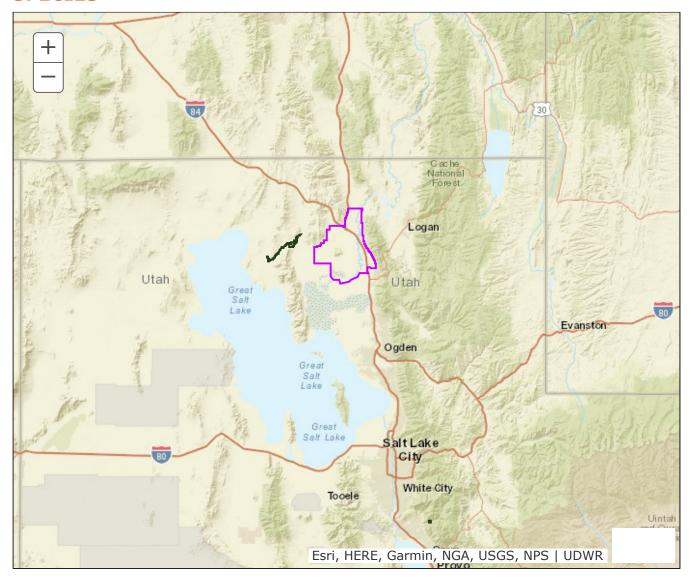


BOUNDARY RECOMMENDATION

UNIT Box Elder, West Bear River

SPECIES Deer



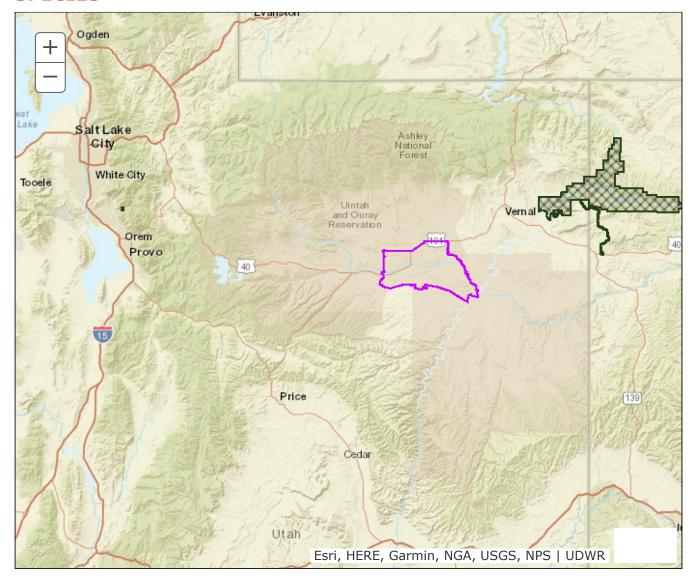
Updated Boundary: Box Elder County--Boundary begins at I-84 and SR-102 near Tremonton; west and south on SR-102 to SR-83; south from SR-83 cross-country to the Bear River Bird Refuge north border; east and southeast along this refuge border to Forest Street; east on this street to I-15; north on I-15 to SR-13; east on SR-13 to SR-38; north on SR-38 to SR-30; west on SR-30 to I-15; south on I-15 to SR-102 near Tremonton. This hunt is comprised of all or largely private property. Hunters should acquire written permission from the landowner before applying for this hunt. Excludes Salt Creek and Public shooting grounds WMAs. Weapon restrictions: Archery, Muzzleloader, Shotgun only. Excludes all CWMUs. USGS 1:100,000 map: Promontory Point, Tremonton. Boundary questions? Call Ogden office, 801-476-2740.



BOUNDARY RECOMMENDATION

UNIT South Slope, Myton

SPECIES Deer



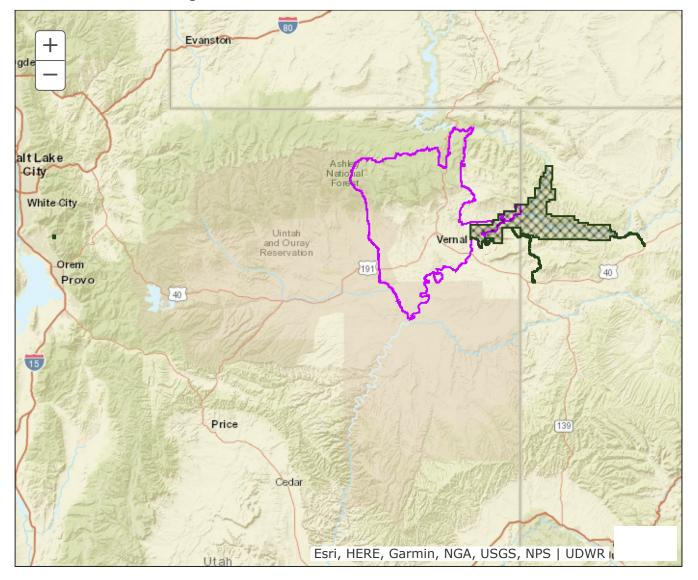
Updated Boundary: Duchesne County—Boundary begins at the Uinta River and US-40 near Fort Duchesne; southeast along the Uinta River to the Duchesne River; southeast along the Duchesne River to the Green River; south and west along the Green River to the BLM boundary near Pariette Draw; west along the BLM boundary to the Pleasant Valley/Antelope Canyon road (CR-31); west along this road to the Antelope Canyon road (CR-27); north on the Antelope Canyon road to US-40 and East River road; northwest on East River road (CR-79) to Arcadia Road (CR-80) at Bridgeland; north on the Arcadia Road (CR-80) to SR-87; east on SR-87 to US-40; east on US-40 to the Uinta River near Fort Duchesne. EXCLUDES ALL NATIVE AMERICAN TRUST LANDS WITHIN THIS BOUNDARY. Excludes all CWMUs. USGS 1:100,000 Maps: Duchesne Boundary Questions? Call Vernal Office, 435-781-9453.



BOUNDARY RECOMMENDATION

UNIT South Slope, Vernal

SPECIES Pronghorn



Updated Boundary: Daggett and Uintah counties-—Boundary begins at the Dry Fork-Whiterocks drainage divide and the Daggett-Uintah county line (summit of the Uinta Mountains); east along the summit of the Uinta Mountains to US-191; north along US-191 to Cart Creek; north along Cart Creek to Flaming Gorge Reservoir; east along Flaming Gorge Reservoir to the Green River; east along the Green River to Gorge Creek; south along Gorge Creek to the USFS/private land boundary at the head of Davenport Draw; south along the USFS/private land boundary on the west side of Davenport Draw to the BLM boundary; south along the BLM boundary approximately one-third of a mile to the rim of Diamond Mountain; south and easterly along this rim until the rim intersects the Diamond Mountain road (Jones Hole Road); southwest along this road to the Brush Creek road; south along this road to the Island Park/Rainbow Park road; east along this road to the Dinosaur National Monument boundary; northeast along this boundary to the Utah-Colorado state line; south along this state line to the Green River; south along this river to the Duchesne River; north along this river to the Uinta River; north along this river to Whiterocks River; north along this river to the

East Fork of the Whiterocks River; north along this river to Whiterocks Lake and USFS Trail #025; northeast on this trail to the Dry Fork-Whiterocks drainage divide; north atop this divide to the Daggett-Uintah county line (summit of the Uinta Mountains). EXCLUDING ALL NATIVE AMERICAN TRUST LAND WITHIN THIS BOUNDARY. USGS 1:100,000 Maps: Dutch John, Vernal. Boundary questions? Call the Vernal office, 435-781-9453.